

School Travel Action Plan (STAP)

Person Responsible for STAP: P Giles (Teacher)

Reviewed: October 2020

Author: E Norman (Shift It Sustainable Travel Ltd)

Review Date: September 2021



CONTENTS

1.0 INTRODUCTION

1.1 Ofsted & Department for children, schools and families

2.0 EXISTING CONDITIONS

- 2.1 Overview
- 2.2 Vehicular Access
- 2.3 Pedestrian & Cycle Access
- 2.5 Bus Service
- 2.5 Rail Service
- 2.6 School Population Spread

3.0 Travel Mode Data

- 3.1 General Information
- 3.2 Modal Split

4.0 Current Offer

- 4.1 Cycle Training
- 4.2 Incentives
- 4.3 Events

5.0 Achievements & Plan

- 5.1 Recent Achievements
- 5.2 Next Steps

6.0 Award Schemes

7.0 School Active Travel Champion

1.0 INTRODUCTION

This travel plan is primarily directed at reducing unnecessary or unsustainable car travel made by staff, pupils and their parents to and from the school site. A good travel plan can bring environmental, health, social and economic benefits both to people travelling to and from the school as well as the local people living in the area. The key benefits which can result following the implementation of a travel plan are outlined below:

Environmental – a reduction in car journeys made to and from the school site reduces the level of air and noise pollution in and around the site highlights the many benefits of sustainable and active travel.

Health – by adopting more sustainable modes of travel, such as walking or cycling, people's physical and mental wellbeing improves, and they lead a healthier lifestyle.

Social – people are not 'cocooned' in their cars and interact with other individuals on their journey to and from the school site. By reducing the motorised traffic and increasing pedestrian and cycle activity will make an area feel safer at the start and end of the school day.

Economic – more sustainable modes can save individuals travel costs. Increasing bus use can make the service to and from the school more viable.

Our mission Statement

Queensgate Primary School encourages and supports the whole school community to travel more actively and sustainably where possible.

Studies show that travelling actively can help develop physical and mental well-being, social interaction, and independent travel skills. We recognise the importance of our children having practice of travelling independently to prepare them for the transition from our primary school to their secondary education setting. We also want them to have the skills required to be able to choose sustainable and active modes beyond their statutory education.

We promote and support sustainable travel with activities and integrate this agenda into our curriculum, wherever possible.

Queensgate has benefited from being part of the Isle of Wight councils' vision for more sustainable and healthy schools. The Isle of Wight Council have successfully bid for department for transport funding to support travel behaviour change projects across the IOW schools. We have engaged with the island-based Shift It project. Shift it has helped us to develop our travel plan and embed active and sustainable travel throughout our school community.



Ofsted produced a sustainable school's document for guidance in 2008. The department for children, schools and families (DCSF) set out a national framework to help schools become a sustainable school.

Schools and sustainability A climate for change?

The Government wants all schools to become 'sustainable schools' by 2020. Inspectors visited a selection of primary and secondary schools to assess teaching about sustainability and progress towards meeting the expectations of the National framework for sustainable schools. In the best lessons, teachers used a range of imaginative activities to help pupils develop and test out their views on complex ethical issues. However, most of the schools visited had limited knowledge of sustainability and work in this area tended to be uncoordinated, often confined to special events rather than being an integral part of the curriculum.

****X** OTSTED - <u>Sustainable School Document</u>

DCSF - National Framework for Sustainable Schools

The Department for children, schools and families national framework for sustainable schools has eight doorways that are routinely inspected by OFSTED. Travel and Traffic is doorway no.3. figure 1.1

There is a set of criteria with four grades that can be obtained by the school; getting started, satisfactory, good, and outstanding. figure 1.1a



Opportunity Rising vehicle use adds to congestion, road accidents and pollution, including carbon emissions. Car-sharing and public transportation help to ease these concerns, while walking and cycling also boost fitness and well-being.

Recommendation (by 2020) We would like all schools to be models of sustainable travel, where vehicles are used only when absolutely necessary and where there are exemplary facilities for healthier, less polluting or less dangerous modes of transport.

Figure 1.1 – doorway no.3 of the national framework for sustainable schools

PART B: SUPPORTING SUSTAINABLE DEVELOPMENT Enter your scores in the right-hand column and calculate your Part B total at the bottom.										
THE FOUR GRADES (AND ASSOCIATED POINTS)										
Doorways	Getting started	0	Satisfactory	3	Good [*]	6	Outstanding**	score		
3 Travel and traffic										
To what extent have you integrated sustainable travel across the curriculum, campus and community?	We have not considered, or have just begun to consider, how to adopt an integrated approach to sustainable travel.	\times	We have audited and understood our opportunities for promoting sustainable travel. We have involved pupils, staff and the community in plans to improve our performance in this area, and we cover the issues in our curriculum.		We involve pupils and staff in the delivery and monitoring of our sustainable travel work, and draw on outside expertise when needed.	\times	We encourage pupils and staff to apply what they have learned about sustainable travel to their lues outside school, and share our learning with the community. We involve stakeholders in periodic evaluations of our progress.			

Figure 1.1a – OFSTED grading criteria

EXISTING CONDITIONS 2.0

2.1 **Overview**

Queensgate Primary School is a foundation school with a capacity of 420 pupils. We are a two form entry school from reception to year 6.

Address: Beatrice Avenue, East Cowes, Isle of Wight, PO32 6PA

Local authority: Isle of Wight (921)

Headteacher/Principal: Mrs Samantha Sillito

Age range: 4 to 11

Phase of education: Primary

School type: Foundation school

Gender of entry: Mixed

ID: URN: 136008, DfE number: 921/2043, UKPRN: 10072314

Establishment status: Open

Telephone: 01983292872

Туре	Numbers
Pupils	403
Staff (full and part-time)	43
Total	446

Table 2.1: Queensgate Primary pupil and staff numbers (September 2020)

Queensgate is located in East Cowes. East Cowes is a town and civil parish to the north of the Isle of Wight, on the east bank of the River Medina, next to its west bank neighbour Cowes. The Isle of Wight is an island off the south coast of England.

Population: 7010 (2011 Census)

Area: 1.97 sq mi (5.1 km²)

Dialing code: 01983

Ceremonial county: Isle of Wight

UK parliament constituency: Isle of Wight

Unitary authority: Isle of Wight



Figure 2.1 - location plan of the school and the Isle of Wight

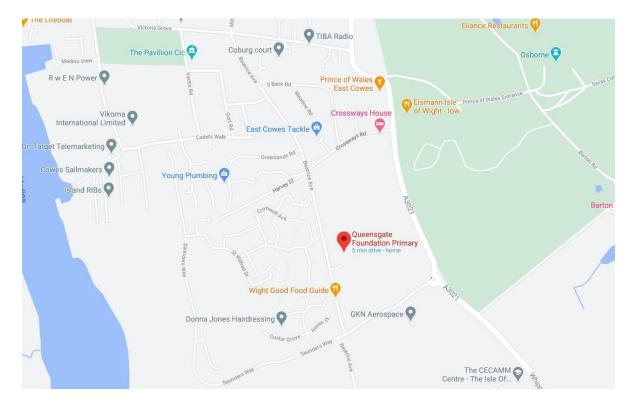


Figure 2.1(a) - A location plan of the school in a local context

2.2 Vehicular Access

Gurnard school can be accessed via a network of local roads. The school is on Beatrice Avenue, which is just off Saunders Way which is connected to the main road through East Cowes. The A3021 is the main thoroughfare through East Cowes, which runs from the South to the North of East Cowes. The A3021 is part of the No.5 and No.4 bus route.

The school has onsite parking for up to 14 cars however this car park is currently under construction. The car park is gated, and these spaces are for staff and visitors only. There is an additional space for deliveries and emergency service access.

2.3 Pedestrian /Cycle Access

Cyclists, scooterists and walkers can access the school via the main gate on Beatrice Avenue. The roads are generally quiet with low speed traffic however during pick up/drop off times Beatrice Avenues becomes busy due to there being parked cars along one side.

Link to Public Rights of way map for the East Cowes area -

https://www.iow.gov.uk/rightsofwaymaps/rowmaps/5_East_Cowes.pdf

The school has a covered bike storage facility directly outside the main entrance that takes up to 10 bikes comfortably. The school plans to increase the capacity of the cycle storage to reflect increased use. There are changing facilities and a shower available for staff use.

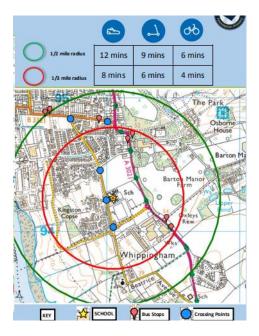


Figure 2.3 - A detailed map of the schools desired active travel zone. A PDF copy is available to download on the schools website.

2.4 Bus Service

The bus service on the Isle of Wight is run by Southern Vectis. There is an extensive network of interconnecting bus routes. Frequency of the public buses are linked to demand and population demographic. Queensgate is serviced by two public bus route, the No.5 and No.4. The No.5 bus route links East Cowes and Newport. The No.4 bus route links Ryde to East Cowes.

The No. 5 travels from Newport to East Cowes and has 18 bus stops. There is a bus stop on the A3021 that is a short walk to the school. The no.5 bus runs approximately every twenty minutes. Figure 2.4a. The No. 4 travels from Ryde to East Cowes and has 29 bus stops. There is a bus stop on the A3021 that is a short walk to the school. The Bus runs approximately every hour.

All routes to be found at https://www.islandbuses.info/services

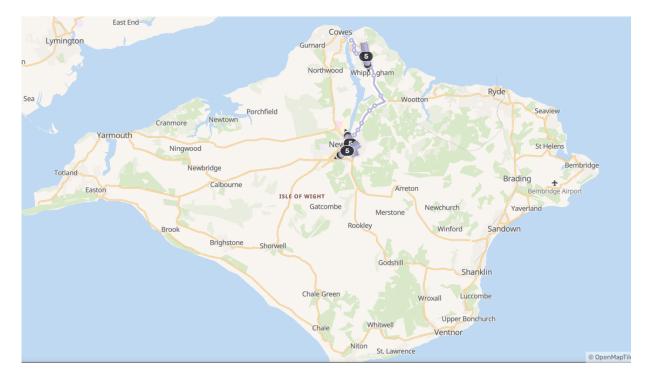
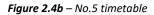


Figure 2.4 A- No.5 Bus route

	Newport Whippingham Osborne House East Cowes
Э	Mondays to Fridays except public holidays
Newport Church Litten	0545 0615 0645 0705 0725 0740 0800 0825 0850 🥫 10 30 50 1510 1530 1550 1610 1630 1650 1710 1730 🔮
Medina Leisure Centre	0550 0620 0650 0710 0730 0745 0805 0830 0855 💱 15 35 55 🙀 1515 1537 1557 1617 1637 1657 1717 1737 👸
Whippingham Forge	0555 0625 0655 0715 0735 0750 0810 0835 0900 see 20 40 00 fg 1520 1542 1602 1622 1642 1702 1722 1742 e
Osborne House	0557 0627 0657 0717 0737 0752 0812 0837 0902
East Cowes Waitrose	0603 0633 0703 0723 0745 0800 0820 0845 0910 N 30 50 10 1530 1553 1613 1633 1653 1713 1733 1753
Newport Church Litten	1800 1830 1855 1925 2005 2045 2125 2205 2250 2335 0045
Medina Leisure Centre	1805 1835 1859 1929 2009 2049 2129 2209 2254 2339 0049
Whippingham Forge	1810 1840 1903 1933 2013 2053 2133 2213 2258 2343 0053
Osborne House	1812 1842 1905 1935 2015 2055 2135 2215 2300 2345 0055
East Cowes Waitrose	1820 1850 1911 1941 2021 2101 2141 2221 2306 2349 0059
	time at Red Funnel terminal
	Fact Course I Ocharge Human Multiplications (Neurosci
	East Cowes Osborne House Whippingham Newport
	East Cowes Osborne House Whippingham Newport
5	East Cowes Osborne House Whippingham Newport
5	
5	Mondays to Fridays except public holidays
5 East Cowes Waitrose	Mondays to Fridays except public holidays 0605 0635 0705 0727 0747 0802 0822 0847 0912 5 32 52 12 1532 1557 1617 1637 1657 1717 1737 1757
Osborne House	Mondays to Fridays except public holidays 0605 0635 0705 0727 0747 0802 0822 0847 0912 5 2 2 1532 1557 1617 1637 1657 1717 1737 1757 0610 0640 0710 0732 0752 0807 0827 0852 0917 9 37 57 17 1537 1602 1622 1642 1702 1722 1742 1802 6
Osborne House Whippingham Campfield Road	Mondays to Fridays Except public holidays 0605 0635 0705 0747 0802 0822 0847 0912 1532 1557 1617 1637 1657 1717 1737 1757 0510 0642 0710 0732 0752 0807 0827 0852 0917 1537 1602 1622 1642 1702 1722 1742 1804 1624 1644 1704 1724 1744 1804 1624 1644 1704 1724 1744 1804 1624 1644 1704 1724 1744 1804 1624 1644 1704 1724 1744 1804 1624 1644 1704 1724 1744 1804 1537 1604 1624 1644 1704 1724 1744 1804 1644 1704 1724 1744 1804 1644 1644 1704 1724 1744 1804 1644 1704 1724 1744 1804 1744
Osborne House Whippingham Campfield Road Medina Leisure Centre	Mondays to Fridays except public holidays 0605 0635 0705 0727 0747 0802 0822 0847 0912 1532 1557 1617 1637 1657 1717 1737 1757 1617 1637 1657 1717 1737 1757 1612 1642 1702 1722 1742 1802
Osborne House Whippingham Campfield Road	Mondays to Fridays Except public holidays 0605 0635 0705 0747 0802 0822 0847 0912 1532 1557 1617 1637 1657 1717 1737 1757 0510 0642 0710 0732 0752 0807 0827 0852 0917 1537 1602 1622 1642 1702 1722 1742 1804 1624 1644 1704 1724 1744 1804 1624 1644 1704 1724 1744 1804 1624 1644 1704 1724 1744 1804 1624 1644 1704 1724 1744 1804 1624 1644 1704 1724 1744 1804 1537 1604 1624 1644 1704 1724 1744 1804 1644 1704 1724 1744 1804 1644 1644 1704 1724 1744 1804 1644 1704 1724 1744 1804 1744
Osborne House Whippingham Campfield Road Medina Leisure Centre	Mondays to Fridays except public holidays 0605 0635 0705 0727 0747 0802 0822 0847 0912 1532 1557 1617 1637 1657 1717 1737 1757 1617 1637 1657 1717 1737 1757 1612 1642 1702 1722 1742 1802
Osborne House Whippingham Campfield Road Medina Leisure Centre	Mondays to Fridays except public holidays 0605 0635 0705 0727 0747 0802 0822 0847 0912 1532 1557 1617 1637 1657 1717 1737 1757 1617 1637 1657 1717 1737 1757 1612 1642 1702 1722 1742 1802
Osborne House Whippingham Campfield Road Medina Leisure Centre O Newport bus station East Cowes Waitrose Osborne House	Mondays to Fridays except public holidays 0605 0635 0705 0727 0747 0802 0827 0817 091 1532 1557 1617 1637 1657 1717 1737 1757 1737 1537 1602 1622 1642 1702 1722 1742 1802 1827 1737 1537 1602 1622 1642 1702 1722 1742 1802 1820 1537 1602 1622 1642 1702 1722 1742 1802 1820 1557 1617 1637 1657 1717 1737 1750 1810 1532 1557 1617 1637 1657 1717 1730 1750 1810 0617 0647 0718 0740 0820 0849 0914 0937 95 19 1557 1627 1642 1702 1724 1744 1804 0624 0654 0730 0752 0814 0829 0849 <t< th=""></t<>
Osborne House Whippingham Campfield Road Medina Leisure Centre Newport bus station East Cowes Waitrose	Mondays to Fridays except public holidays 0605 0635 0705 0722 0747 0802 0842 0847 0912 32 52 12 0610 0640 0710 0732 0752 0807 0827 0852 0917 37 57 17 0617 0647 0718 0748<002 0872 0892 0844 0919 59 1537 1602 1622 1642 1702 1722 1742 1802 0617 0647 0718 0748<002 0872 0837 59 19 1539 1604 1644 1704 1724 1744 1804 0624 0654 0730 0752 0814 0829 0849 0914 0937 57 17 73 1820 1850 1912 1942 2022 2102 2142 2222 207 2350 10100
Osborne House Whippingham Campfield Road Medina Leisure Centre Newport bus station East Cowes Waitrose Osborne House Whippingham Campfield Road Medina Leisure Centre	Mondays to Fridays except public holidays 0605 0635 0705 0727 0747 0802 0822 0847 0912 50 32 52 12 1532 1557 1617 1637 1657 1717 1737 1757 1537 1602 1622 1642 1702 1722 1742 1802 1800 1829 1539 1604 1624 1702 1722 1742 1802 1800 1829 164 1704 1724 1744 1804 1644 1704 1724 1744 1804 1644 1704 1724 1742 1802 1855 1610 1630 1650 1642 1702 1722 1742 1802 1825 1645 1644 1704 1724 1744 1804 1650 1710 1707 1757 1557 1622 1642 1702 1722 1742 1802 1825 1855 1912 1942 1822 1623 1642
Osborne House Whippingham Campfield Road Medina Leisure Centre Newport bus station East Cowes Waltrose Osborne House Whippingham Campfield Road	Mondays to Fridays except public holidays 0605 0635 0705 0727 0747 0802 0822 0847 0912 532 52 12 1532 1557 1617 1637 1657 1717 1737 1757 0610 0640 0710 0732 0752 0807 0827 0852 0917 533 37 57 17 1537 1602 1622 1642 1702 1722 1742 1802 0617 0647 0718 0740 0802 0817 0852 0917 549 39 59 19 549 1604 1624 1704 1724 1744 1804 1539 1604 1624 1704 1724 1744 1804 0612 0642 0712 0734 0754 0809 0829 0844 0919 569 57 17 37 1539 1604 1624 1704 1724 1744 1804 1539 1604 1624 1701 1730 1750 1750 1750 1750 1750 1750 1750 175



Additional journeys operate on schooldays at	55	65	Additional journeys operate on schook	days	at
	22		route number	65	55
Newport Church Litten	-	1545	Victoria Grove Gordon Lodge 0	0753	0807
Medina College	1515	•			0812
Medina Leisure Centre		1552			0817
Whippingham Forge	1520	1557			
Osborne House		1600	11 2 2 2 2 2 2		0819
			Medina College	•	0827
East Cowes Waitrose	1530	1608	Medina Leisure Centre 0	817	-
			Newport Bus Station ()	829	-
These services are only availab use by scholars	le for		These services are only available for use by s	chola	ars

Figure 2.4c - School Service Bus Timetables

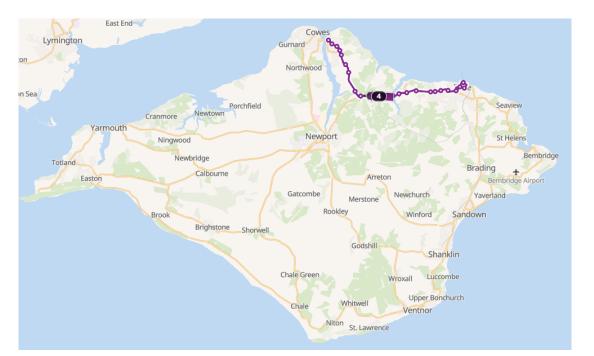


Figure 2.4D- No.4 Bus route

	Ryd	e Bir	istea	ad	Woo	otton	WI	hippi	ingha	m I (Osbo	ne Ho	ouse	East C	owes
	Mondays to Saturdays except public holidays														
ORYDE bus station stand F Binstead Ringwood Road Wootton Bridge Sloop Inn Whippingham Forge Osborne House East Cowes Waitrose	0643 0647 0652 0654	0805	then hourly at	50 59 05 11 13 18	until	1550 1559 1605 1611 1613 1618	1659 1708 1714 1720 1722 1727	1803 1814 1820 1821	8 1917 4 192 0 1926 2 1928	7 201 1 202 5 202 8 202	1 210 6 213 8 213	3 2217 7 2221 3 2226	2310 2318 2322 2343 2345 2349		
this journey runs on these journeys operate as route 9 between Ryde Mondays to Fridays only and Newport, continuing as route 5 to East Cowes															
4									-		Woot	ton f	Binste	ead Ry	/de
	Mone	days t	o Sa	turo	lays	exce	pt pu	iblic h	oliday	s					
East Cowes Waitrose Osborne House Whippingham Campfield Road Wootton The Cedars Binstead Newnham Road © © Ryde bus station		0825 0827 0832 0839	hen hourly a	0 5 7 2 9	1	625 1 627 1 632 1 639 1	733 1 735 1 740 1 747 1	1833 1835 1840 1847	1939 1941 1945 1950	2039 2041 2045 2050	2107 2109 2135	2235 2239 2241 2245 2250 2258			
	this journey runs on this journey operates as route 5 between East Cowes and Newport, continuing as route 9 to Ryde									5					

Figure 2.4E- No.4 Timetable

2.5 Rail Service

There are currently no services providing direct access to Queensgate by this mode. There is a railway service on the Isle of Wight run by South Western Railway called the island line. The island line runs between Ryde Pier Head and Shanklin. There is not a station close enough to Queensgate for this to be a viable way to get to school.



2.6 Access to local amenities

Queensgate Primary is a short distance walking distance from a local community run shop, located also on Beatrice Avenue.

2.7 Geographical spread of school population

Most of the pupils attending Queensgate primary school live within a mile of the school.

	Pupil Numb	ers		Pupil Percentage					
School	< 1 mile	< 2 miles	< 3 miles	> 3 miles	Total	< 1 mile	< 2 miles	< 3 miles	> 3 miles
Queensgate Primary	353	28	6	13	400	88.25	7.0	1.5	3.25

Figure 2.7 - Hampshire & IOW Census Data Autumn 2019-2020

3.0 TRAVEL MODE DATA

3.1 General Information

Queensgate values the importance of up to date and reliable data. This data is used to inform the school on seasonal travel trends, measure the effectiveness of working with external organisations and monitor whether the bike and scooter parking reflects the demand.

3.2 Modal Split

Travel mode data has been collected since September 2015. The first data was collected by SUSTRANS charity by administering a hands up survey. A hands up survey method is asking the children how they 'mostly' travel to school'. This took place twice in the academic year.

Queensgate now collects travel mode data via the Shift It web-based app. This application can be used on all platforms and devices, including interactive whiteboards. Data has been collected this way since September 2018. The raw data is collected via a touchscreen device during morning registration. Data range is taken for complete academic years. Figure 3.2

	2018-19	2019-20
No of touchscreen interactions	4974	994

Bike	351	51
Walk	1275	389
Scooter	702	84
Skateboard	79	9
Bus	76	7
Car	2173	406
Train	25	5
Absent	293	43
Sustainable Mode %	48.3	53.6*

Figure 3.1 – Complete academic year travel mode split data

* COVID 19 – Lockdown from March 2020. Summer Term missed.

4.0 CURRENT OFFER

4.1 Cycle Training

Cycle training has been offered to all children across the school at some point in the school year. We value all stages of riding a bike, from learning to ride a bike to completing on road training.

Shift It have provided Bikeability level 1&2 training to all year 5&6 children at Queensgate.

4.2 Incentives

Shift It Award – Queensgate have gained Bronze, Silver and Gold award over a two-year period, starting to meet the criteria in 2018. Queensgate engage with the Shift It award scheme.

4.3 Events

Road Safety week

Schools walk the Wight

Active Travel Weeks – Queensgate has participated in at least two island wide active travel weeks every year since 2016.

5.0 Achievements and Plan

5.1 Recent Achievements - 2017 to 2020

- Hosted a series of successful sustainable travel events for Queensgate.
- Engaged with the 'Shift It' programme and have achieved the GOLD SCHOOLS AWARD!
- Offer every child in the school some form of cycle training from Balance Bikes in Early Years to Bikeability in years 5&6.
- Invited the Wight cycle and Shift-it team to run several cycle training sessions across KS2.
- Use the Shift-It data collection app to keep track of the school's travel mode habits and trends.

- Produced a School Travel Action plan, which is updated during the first term of each year. This plan is on our website.
- Held at least two active travel days throughout each year.
- Have had regular active travel themed assemblies during the year.
- Dr bike sessions to maintain school bikes
- Cycle/scooter facilities included in new build plans
- •

5.2 Next Steps – 2020 to 2021

- To complete a school street audit to gauge the feasibility for closing the street directly outside the school for drop off and pick up times.
- To offer all school staff the opportunity to buy a bike through the HMRC backed Cycle 2 Work scheme.
- To use the new leaderboard app as a part of the morning registration process.
- To send a bi-monthly Shift-It newsletter out to parents and guardians.
- To offer cycle training DfE guidance on COVID bubbled groups to be observed.
- Offer led walks to ks2
- Offer Geocaching route around the school so that

6.0 Award Schemes

In 2018 Queensgate was awarded the Shift It Gold Award.



The Shift It Award is linked to this School Travel Action Plan and follows set criteria.

- **People** Having the following people engaged in sustainable travel agenda
- Policy and Planning Having a plan which is used as a working document
- Promotion Ensure events, activities and the schools plan is communicated clearly with pupils, staff and parents
- Activities Have a programme of Activities that are linked to sustainable travel agenda.
- Facilities Ensure the school has adequate facilities
- **Data** Collect data regularly enough to be able to measure the school communities travel habits to and from school.

7.0 School Active Travel Champion – Roles and Responsibilities

This is a generic staff role and responsibility description for a school active travel champion. This role will be written into the School Travel Action Plan and is reviewed during the persons annual review / CPD. This role can be transferred to another member of staff at any point that the current school champion cannot continue.

Reviewed: January 2021

School: Queensgate Primary School

Name: Pete Giles

Role: To promote sustainable and active modes of travel to and from school. This will be achieved by organising a range of events and activities across the key stages.

Responsibilities:

- To ensure that a School Travel Action Plan(STAP) is in place, reviewed on a regular basis and available on the schools website.
- To act as a link between the school and external organisations offering activities linked with active and sustainable travel.
- To link with a local cycle training provider and offer a cycle training programme across the school.
- To communicate and promote any active travel related events and activities to the parents of pupils at the school. This can be achieved via letters home, newsletters, and social media.
- To set up and meet with a student advocacy group Active Travel Crew (ATC). They can assist at events and activities.
- To ensure that the travel trips to and from school are recorded on a regular basis to understand how your school community travel to and from school. This data must be monitored and reported on as part of the STAP review.
- To share good news stories with the Queensgate primary community
- To set up a scheme to rewards children for travelling in a way that is both sustainable and active. E.g. The Golden Lock
- To communicate any sustainable travel news, activities or benefits to the staff. E.g. Cycle 2 Work Scheme